

VAN NESS & MARKET DESIGN ALTERNATIVES: DESIGN COMPARISON



WHY IS THERE A DESIGN ALTERNATIVE FOR THE VAN NESS & MARKET AREA?

PUBLIC INPUT

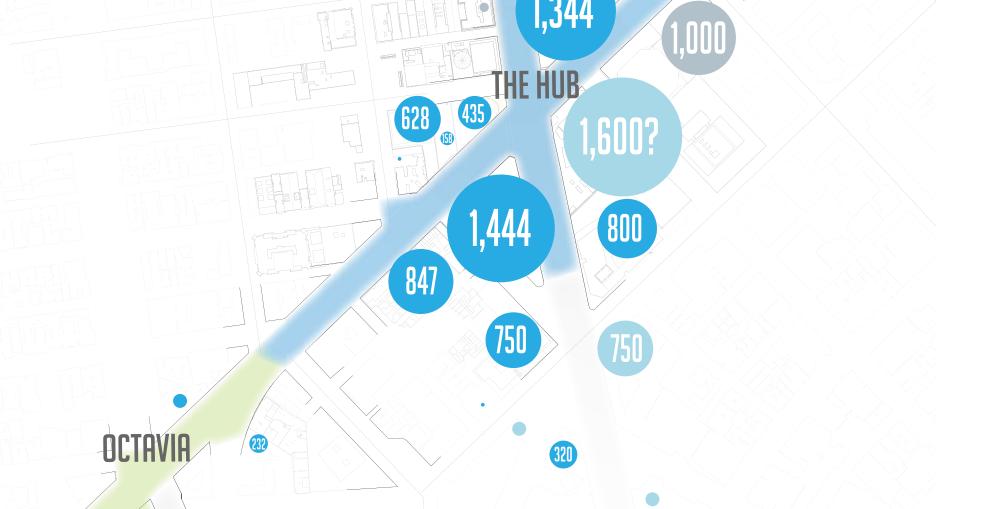
- The Van Ness and Market intersection was identified by the community as a top priority during the Hub planning process.
- Community members expressed strong concerns over existing conditions, as seen in the quotes below

Ness/Otis/Mission intersections are functionally and from an urban design perspective probably the worst in the City. They don't work for anyone. They could function as grand gateways and vibrant crossroads, but are a complete failure." 14 Unless something is done to rein in the traffic that passes through the area, despite all your good intentions and efforts to make it more livable and inviting, the [area] will remain a wasteland. The City needs to seriously look at strategies to reduce traffic."

LAND USE CHANGES

• Long-planned, substantial high-density residential development is under way in the immediate area, with the majority concentrated within one block of the Van Ness and Market intersection and Van Ness Muni Station

ESTIMATED NUMBER OF NEW RESIDENTS, BY BUILDING The geometry of the



SAFETY/VISION ZERO


- The Van Ness and Market intersection has hazards, conflicts and blockages when vehicles turn
- All streets near the intersection are Vision Zero High-Injury Corridors, and there are significant numbers of collisions at this intersection
- With thousands of people soon living near this intersection, plus the new center-running Van Ness Bus Rapid Transit line, there is a growing need to improve safety for all users


INTERSECTION **GEOMETRY CONCERNS**

northwest and southeast corners allows cars to take turns at high speed, putting crossing pedestrians in danger

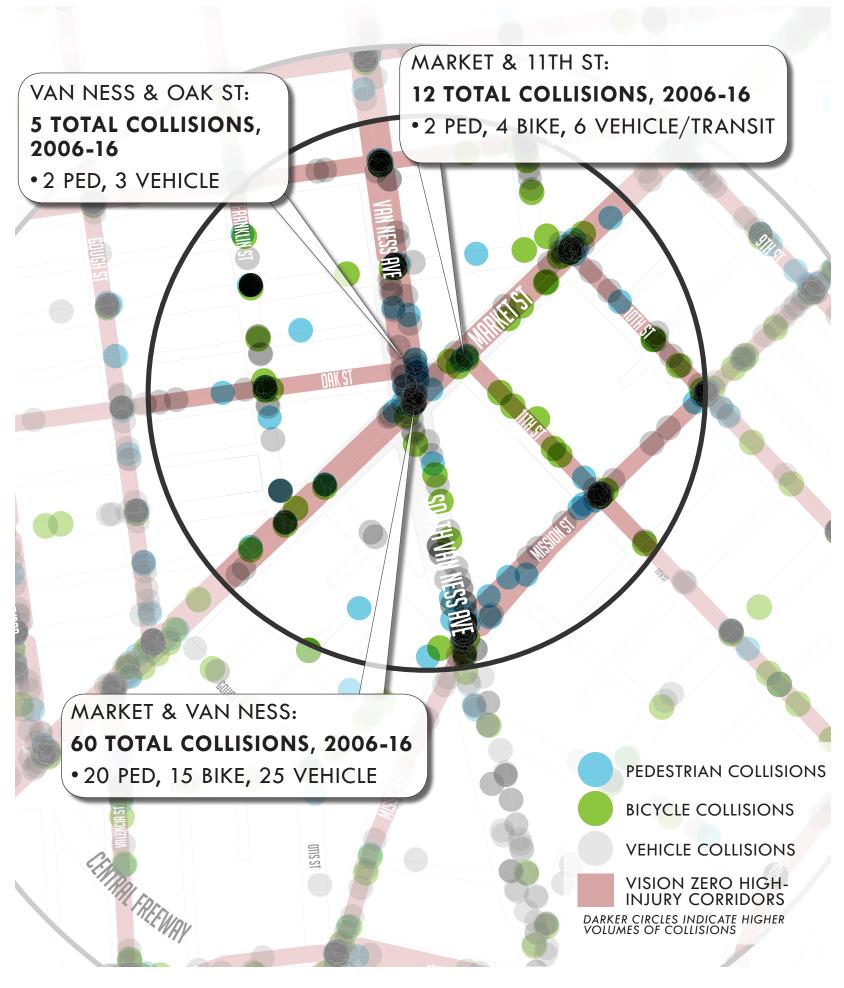
Tight-angle right-turns at the northeast and southwest corners are difficult maneuvers for some vehicles, especially trucks. They often create blocked traffic and conflict with people walking and on bicycles

Conflicts will only increase with the new center-running Bus Rapid Transit (BRT)









EXISTING

On Market Street, looking west (outbound) at Van Ness



PROPOSED PROJECT



Please note: Design details shown here, such as building facades, Muni portal canopies, and trees, are conceptual. They should be understood to be graphical representations only of potential design features

DESIGN ALTERNATIVE















